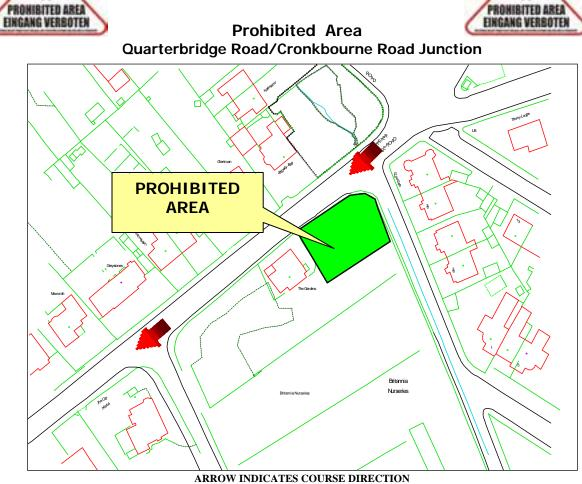
IF YOU ARE IN OR REMAIN IN A PROHIBITED OR RESTRICTED AREA, YOU ARE BREAKING THE LAW AND COULD CAUSE THE RACE OR PRACTICE TO BE STOPPED UNAUTHORISED REMOVAL OF THIS SIGN MAY RESULT IN PROSECUTION



WHILE THE ROAD IS CLOSED THE PUBLIC ARE NOT PERMITTED IN THIS AREA





TT/MGP 1(2)





Prohibited Area

Quarterbridge Road/Brunswick Road



ARROW INDICATES COURSE DIRECTION

WHILE THE ROAD IS CLOSED THE PUBLIC ARE NOT PERMITTED IN THIS AREA







Prohibited Area Quarterbridge Road/Devonshire Road



ARROW INDICATES COURSE DIRECTION



TT/MGP 2(2)





Restricted Area

QB – Braddan Bridge



ARROW INDICATES COURSE DIRECTION



TT/MGP 3(1)



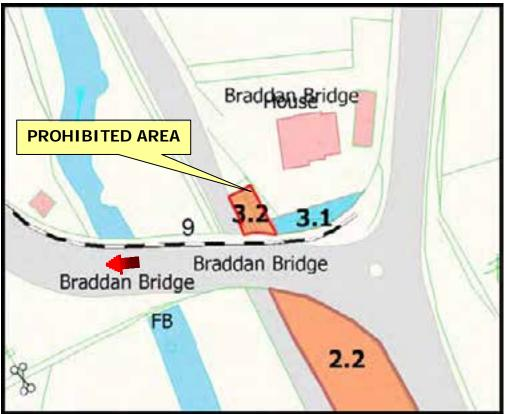
WHILE THE ROAD IS CLOSED THE PUBLIC ARE NOT PERMITTED IN THIS AREA







Prohibited Area Braddan Bridge steps to Access Road



ARROW INDICATES COURSE DIRECTION





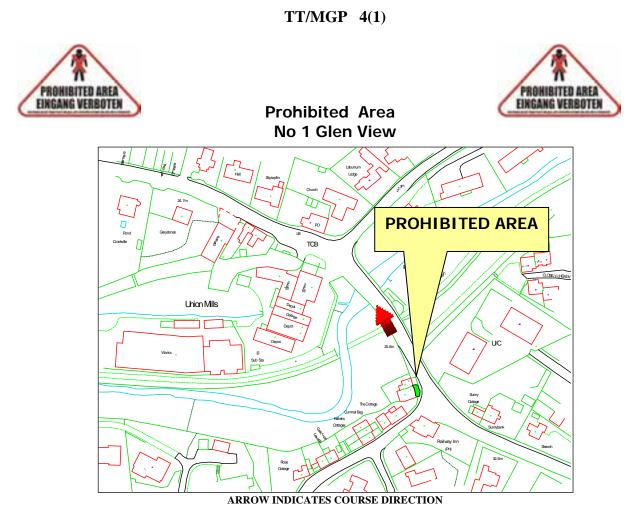


Prohibited Area Rural Industries to Snugborough House




ARROW INDICATES COURSE DIRECTION







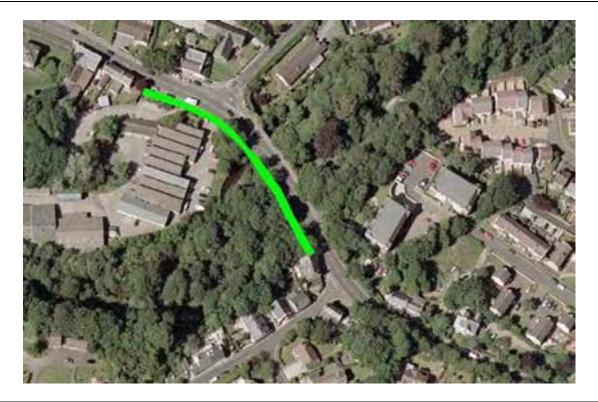


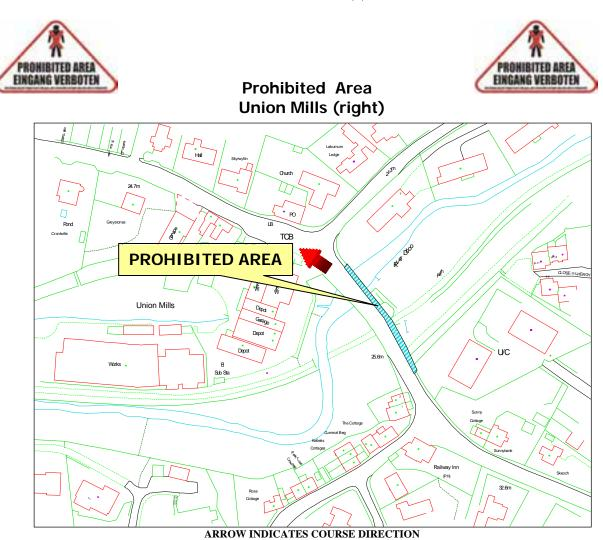
TT/MGP 4(3)



ARROW INDICATES COURSE DIRECTION

WHILE THE ROAD IS CLOSED THE PUBLIC ARE NOT PERMITTED IN THIS AREA



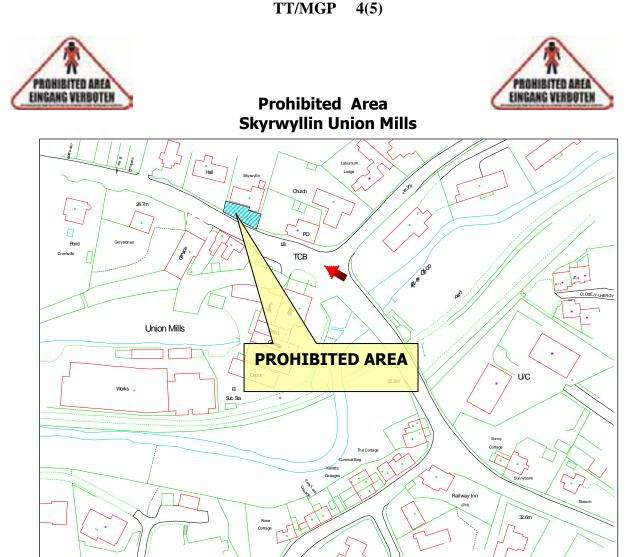


TT/MGP 4(4)

ARROW INDICATES COURSE DIRECTION

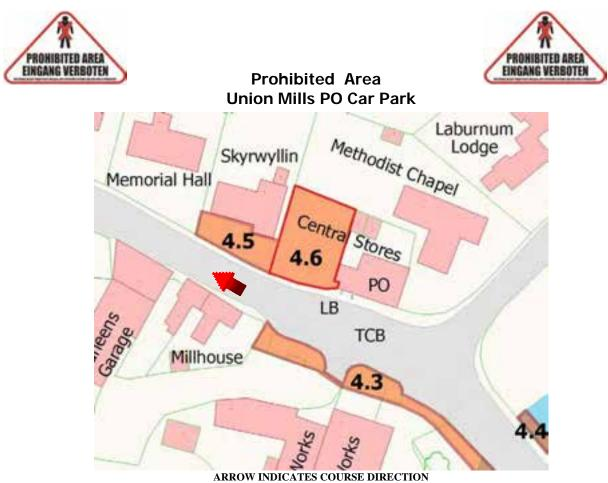
WHILE THE ROAD IS CLOSED THE PUBLIC ARE NOT PERMITTED IN THIS AREA





ARROW INDICATES COURSE DIRECTION







TT/MGP 5(1)



WHILE THE ROAD IS CLOSED THE PUBLIC ARE NOT PERMITTED IN THIS AREA



TT/MGP 5(2)



WHILE THE ROAD IS CLOSED THE PUBLIC ARE NOT PERMITTED IN THIS AREA



<image><image><image>

WHILE THE ROAD IS CLOSED THE PUBLIC ARE NOT PERMITTED IN THIS AREA



IF YOU ARE IN OR REMAIN IN A PROHIBITED OR RESTRICTED AREA, YOU ARE BREAKING THE LAW AND COULD CAUSE THE RACE OR PRACTICE TO BE STOPPED UNAUTHORISED REMOVAL OF THIS SIGN MAY RESULT IN PROSECUTION

TT/MGP 6(1)

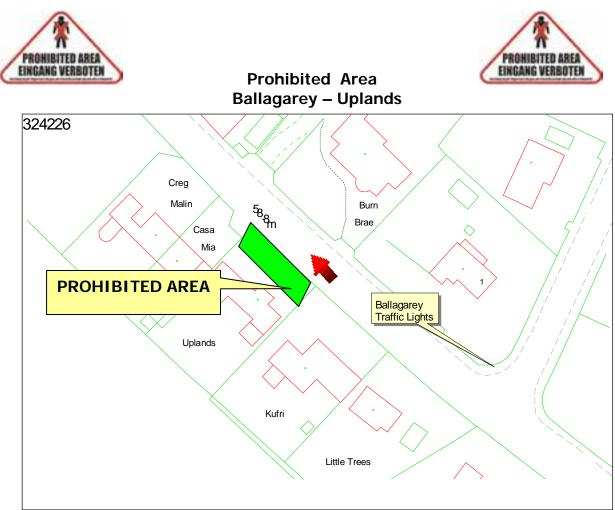
PROHIBITED AREA EINGANG VERBOTEN PRONIBITED AREA **EINGANG VERBOTEN Prohibited Area** Ballagarey – Kufri 58.8m eq alin 6.4 Burn Brae Casa Mia The Mooring **PROHIBITED AREA** 6. Kufri ittle Trees ARROW INDICATES COURSE DIRECTION

TT/MGP 6(2)

WHILE THE ROAD IS CLOSED THE PUBLIC ARE NOT PERMITTED IN THIS AREA



TT/MGP 6(3)

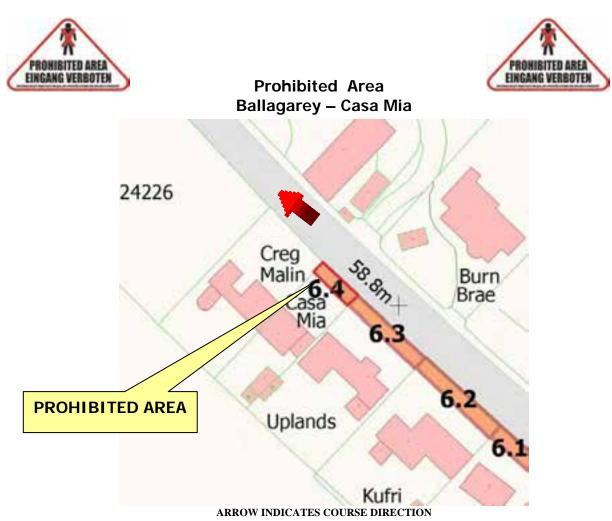


ARROW INDICATES COURSE DIRECTION

WHILE THE ROAD IS CLOSED THE PUBLIC ARE NOT PERMITTED IN THIS AREA

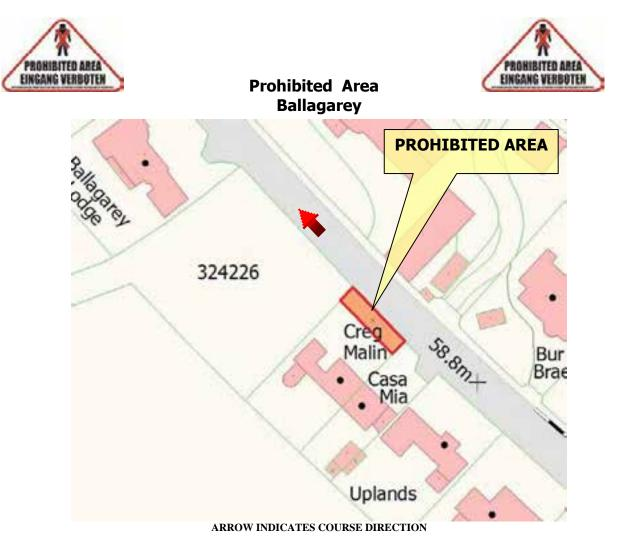


TT/MGP 6(4)



WHILE THE ROAD IS CLOSED THE PUBLIC ARE NOT PERMITTED IN THIS AREA







TT/MGP 7(1)

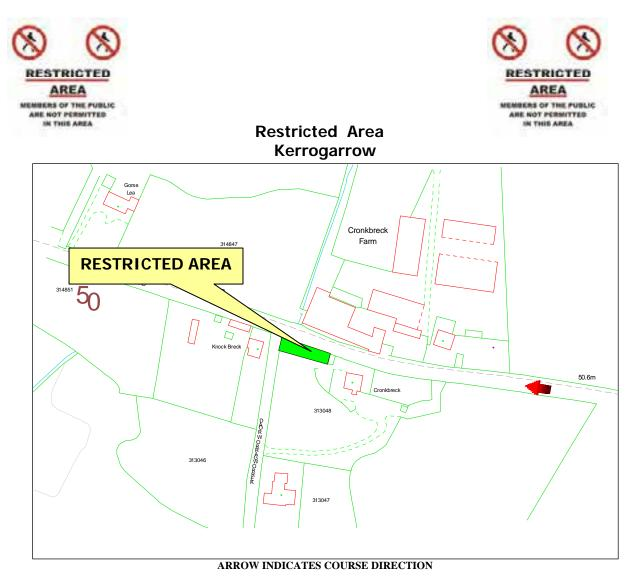


ARROW INDICATES COURSE DIRECTION


WHILE THE ROAD IS CLOSED THE PUBLIC ARE NOT PERMITTED IN THIS AREA



TT/MGP 8(2)



WHILE THE ROAD IS CLOSED THE PUBLIC ARE NOT PERMITTED IN THIS AREA





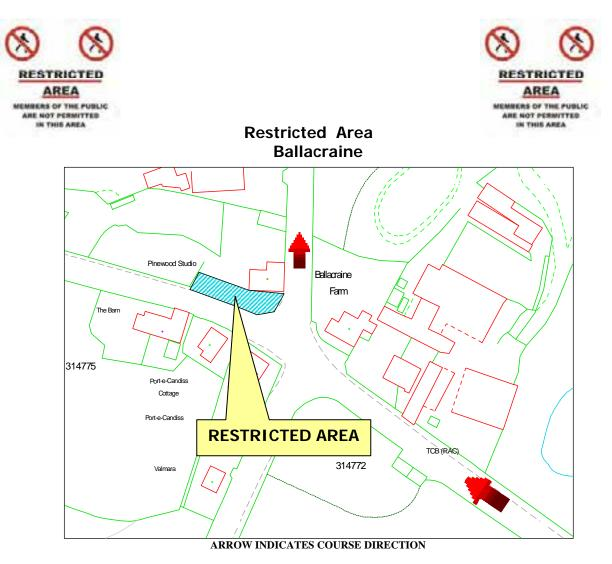


TT/MGP 8(4)



WHILE THE ROAD IS CLOSED THE PUBLIC ARE NOT PERMITTED IN THIS AREA

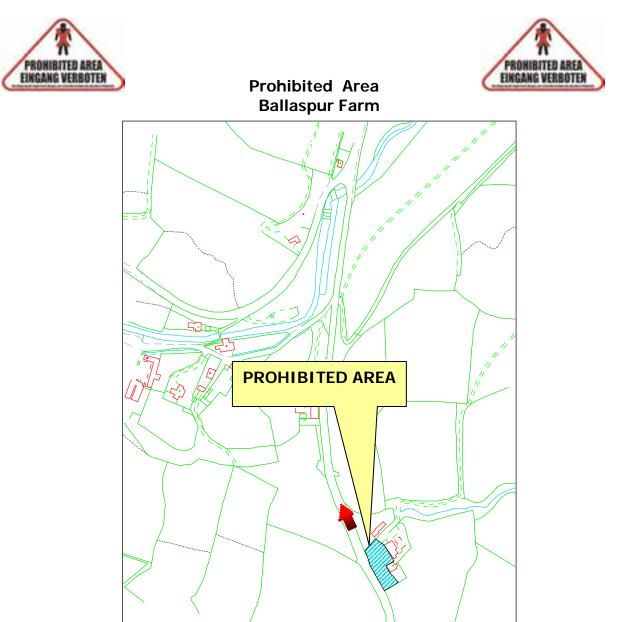






IF YOU ARE IN OR REMAIN IN A PROHIBITED OR RESTRICTED AREA, YOU ARE BREAKING THE LAW AND COULD CAUSE THE RACE OR PRACTICE TO BE STOPPED UNAUTHORISED REMOVAL OF THIS SIGN MAY RESULT IN PROSECUTION

TT/MGP 9



ARROW INDICATES COURSE DIRECTION

WHILE THE ROAD IS CLOSED THE PUBLIC ARE NOT PERMITTED IN THIS AREA



IF YOU ARE IN OR REMAIN IN A PROHIBITED OR RESTRICTED AREA, YOU ARE BREAKING THE LAW AND COULD CAUSE THE RACE OR PRACTICE TO BE STOPPED UNAUTHORISED REMOVAL OF THIS SIGN MAY RESULT IN PROSECUTION

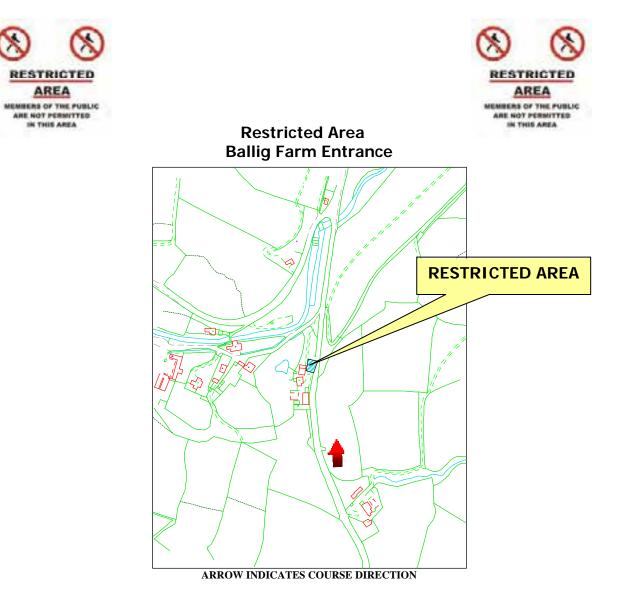
TT/MGP 10







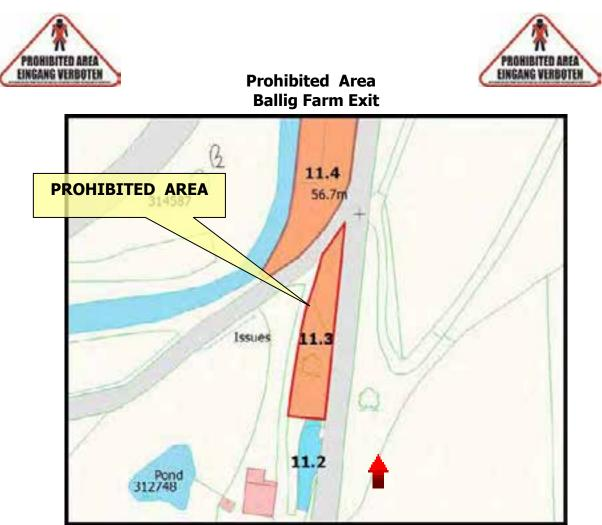
TT/MGP 11(2)



WHILE THE ROAD IS CLOSED THE PUBLIC ARE NOT PERMITTED IN THIS AREA



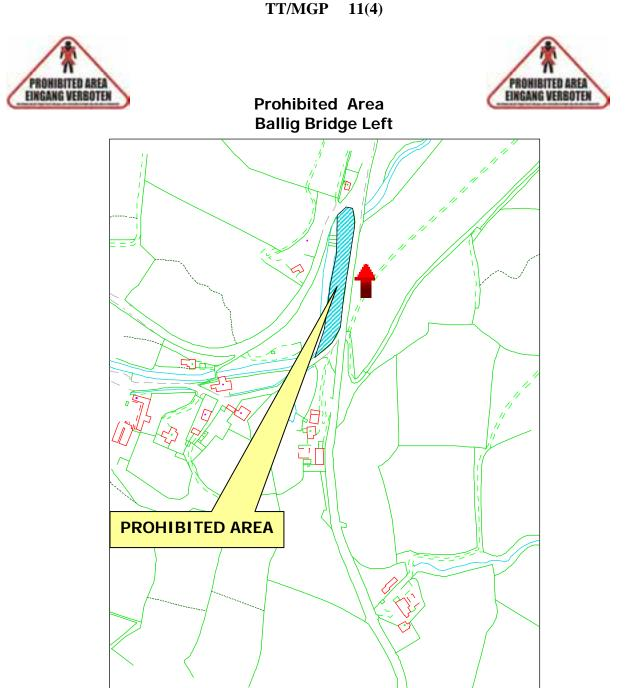
TT/MGP 11(3)



ARROW INDICATES COURSE DIRECTION

WHILE THE ROAD IS CLOSED THE PUBLIC ARE NOT PERMITTED IN THIS AREA

NO PHOTO AVAILABLE



ARROW INDICATES COURSE DIRECTION

NO PHOTO AVAILABLE

TT/MGP 11(5)



WHILE THE ROAD IS CLOSED THE PUBLIC ARE NOT PERMITTED IN THIS AREA



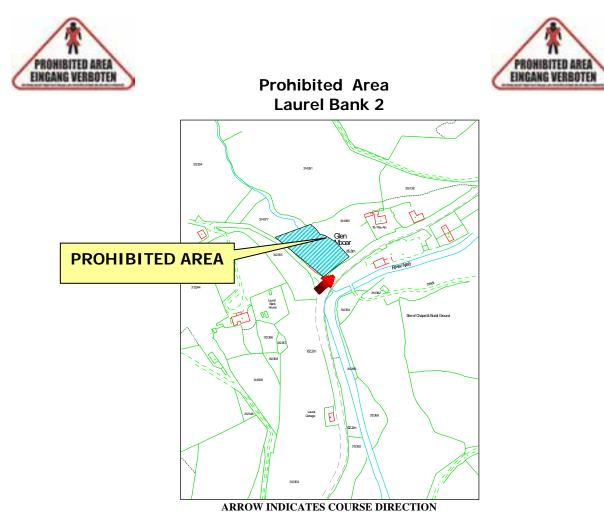
TT/MGP 12(1)



WHILE THE ROAD IS CLOSED THE PUBLIC ARE NOT PERMITTED IN THIS AREA



TT/MGP 12(2)



WHILE THE ROAD IS CLOSED THE PUBLIC ARE NOT PERMITTED IN THIS AREA



TT/MGP 13(1)

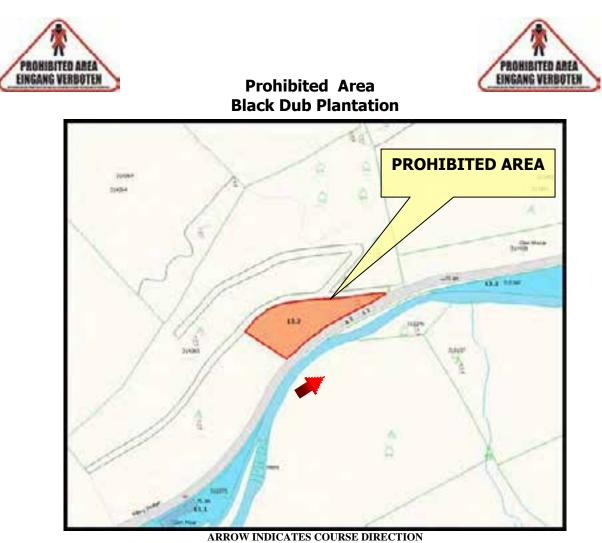


ARROW INDICATES COURSE DIRECTION

WHILE THE ROAD IS CLOSED THE PUBLIC ARE NOT PERMITTED IN THIS AREA



TT/MGP 13(2)



WHILE THE ROAD IS CLOSED THE PUBLIC ARE NOT PERMITTED IN THIS AREA



TT/MGP 13(3)



ARROW INDICATES COURSE DIRECTION

WHILE THE ROAD IS CLOSED THE PUBLIC ARE NOT PERMITTED IN THIS AREA

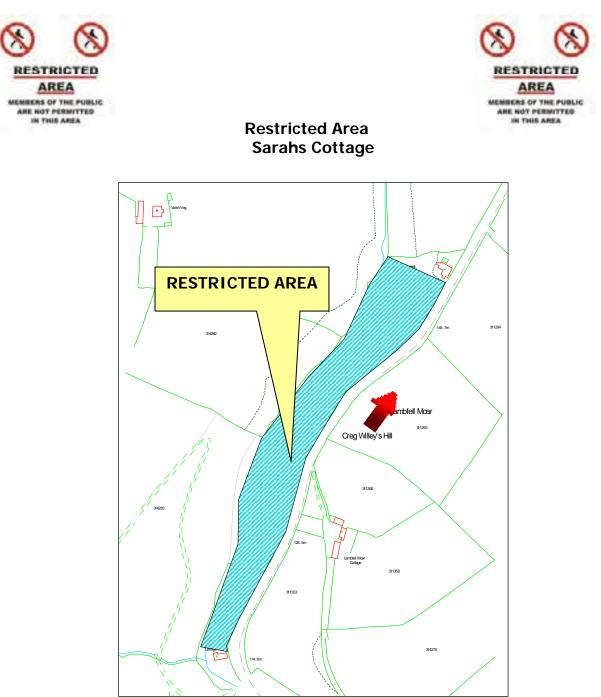


TT/MGP 14



WHILE THE ROAD IS CLOSED THE PUBLIC ARE NOT PERMITTED IN THIS AREA

NO PHOTO AVAILABLE



ARROW INDICATES COURSE DIRECTION

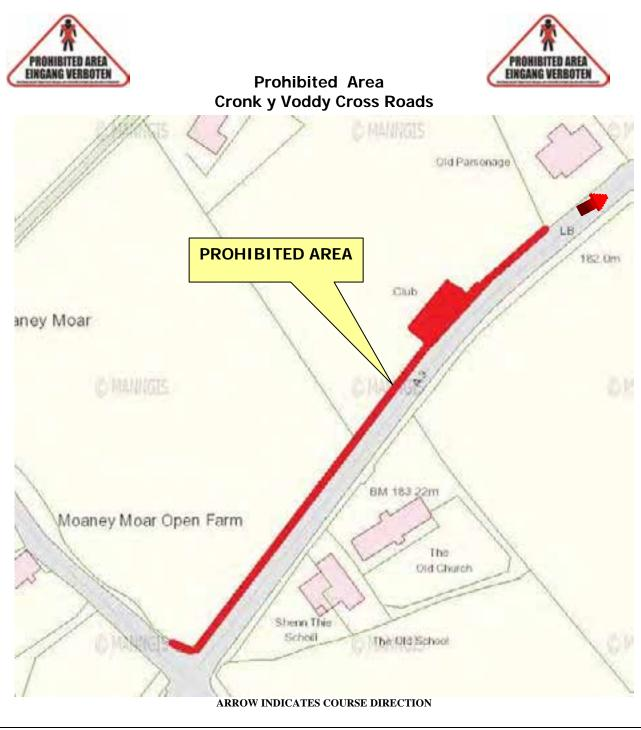
WHILE THE ROAD IS CLOSED THE PUBLIC ARE NOT PERMITTED IN THIS AREA

NO PHOTO AVAILABLE

IF YOU ARE IN OR REMAIN IN A PROHIBITED OR RESTRICTED AREA, YOU ARE BREAKING THE LAW AND COULD CAUSE THE RACE OR PRACTICE TO BE STOPPED UNAUTHORISED REMOVAL OF THIS SIGN MAY RESULT IN PROSECUTION

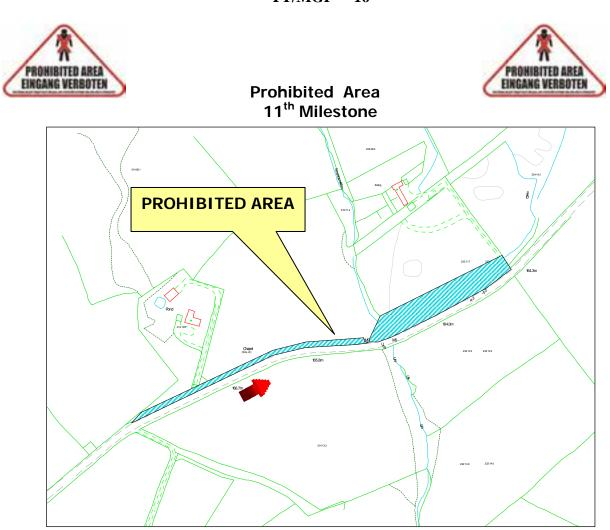
TT/MGP 15

TT/MGP 15.5



WHILE THE ROAD IS CLOSED THE PUBLIC ARE NOT PERMITTED IN THIS AREA

No Photo



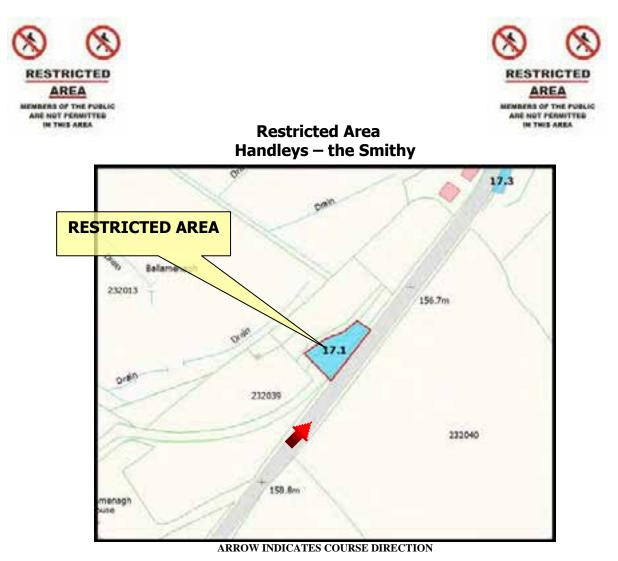
ARROW INDICATES COURSE DIRECTION



IF YOU ARE IN OR REMAIN IN A PROHIBITED OR RESTRICTED AREA, YOU ARE BREAKING THE LAW AND COULD CAUSE THE RACE OR PRACTICE TO BE STOPPED UNAUTHORISED REMOVAL OF THIS SIGN MAY RESULT IN PROSECUTION

TT/MGP 16

TT/MGP 17(1)



WHILE THE ROAD IS CLOSED THE PUBLIC ARE NOT PERMITTED IN THIS AREA









TT/MGP 18(1)



WHILE THE ROAD IS CLOSED THE PUBLIC ARE NOT PERMITTED IN THIS AREA

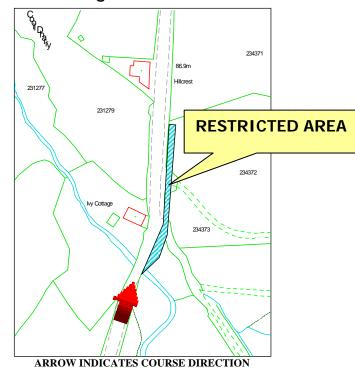


TT/MGP 18(2)





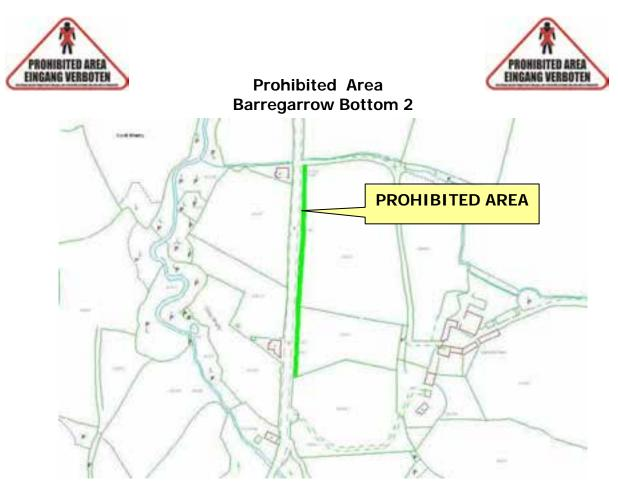
Restricted Area Barregarrow Bottom 1



WHILE THE ROAD IS CLOSED THE PUBLIC ARE NOT PERMITTED IN THIS AREA



TT/MGP 18(3)



WHILE THE ROAD IS CLOSED THE PUBLIC ARE NOT PERMITTED IN THIS AREA



TT/MGP 19(1)



ARROW INDICATES COURSE DIRECTION

WHILE THE ROAD IS CLOSED THE PUBLIC ARE NOT PERMITTED IN THIS AREA



<image><image><section-header><section-header><image>

ARROW INDICATES COURSE DIRECTION

WHILE THE ROAD IS CLOSED THE PUBLIC ARE NOT PERMITTED IN THIS AREA



IF YOU ARE IN OR REMAIN IN A PROHIBITED OR RESTRICTED AREA, YOU ARE BREAKING THE LAW AND COULD CAUSE THE RACE OR PRACTICE TO BE STOPPED UNAUTHORISED REMOVAL OF THIS SIGN MAY RESULT IN PROSECUTION

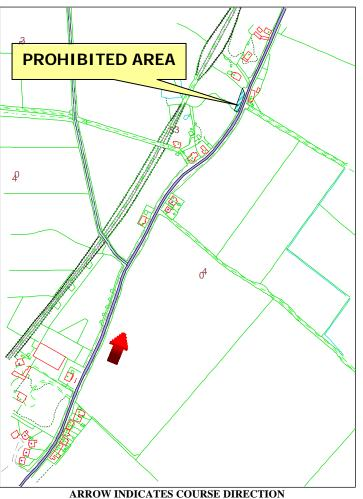
TT/MGP 19(2)

TT/MGP 20(1)





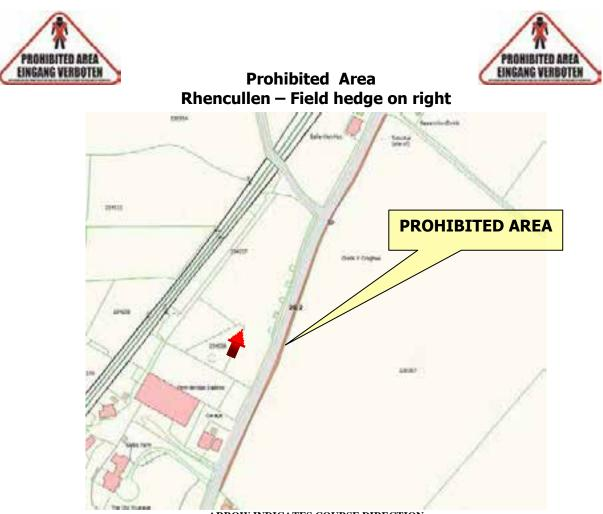
Prohibited Area Rhencullen – Arenthou Field



WHILE THE ROAD IS CLOSED THE PUBLIC ARE NOT PERMITTED IN THIS AREA



TT/MGP 20(2)



ARROW INDICATES COURSE DIRECTION

WHILE THE ROAD IS CLOSED THE PUBLIC ARE NOT PERMITTED IN THIS AREA

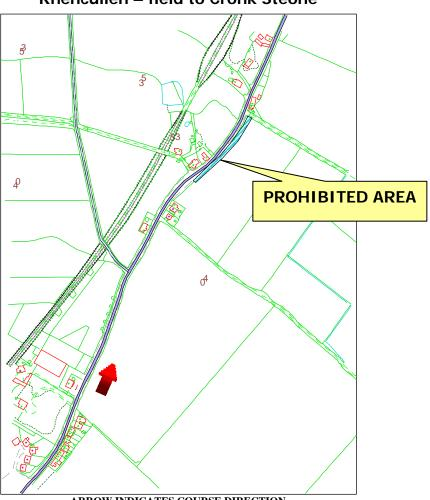


TT/MGP 20(3)





Prohibited Area Rhencullen – field to Cronk Steone



ARROW INDICATES COURSE DIRECTION

WHILE THE ROAD IS CLOSED THE PUBLIC ARE NOT PERMITTED IN THIS AREA



TT/MGP 20(4)





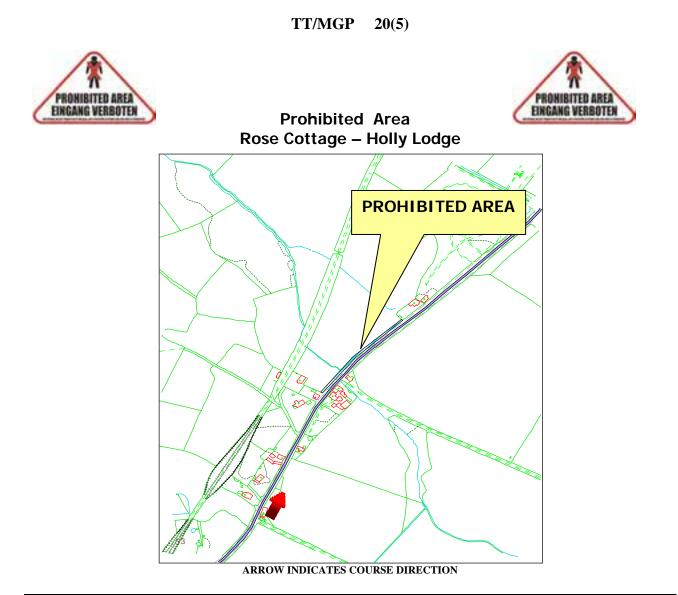
Prohibited Area Rhencullen – field before Ballawotnot



ARROW INDICATES COURSE DIRECTION

WHILE THE ROAD IS CLOSED THE PUBLIC ARE NOT PERMITTED IN THIS AREA











Prohibited Area Rhencullen – field after Ballawotnot



WHILE THE ROAD IS CLOSED THE PUBLIC ARE NOT PERMITTED IN THIS AREA



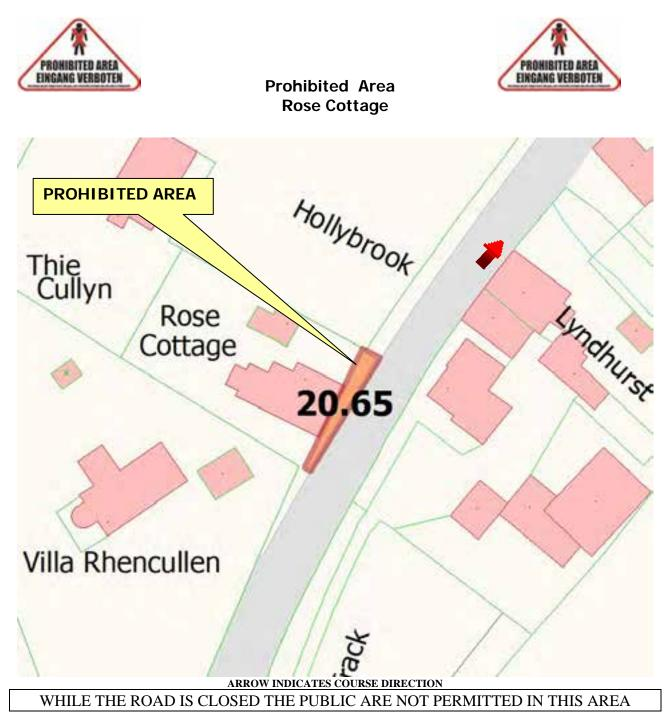


Photo not available

TT/MGP 20(7)





Prohibited Area Bishopscourt North



WHILE THE ROAD IS CLOSED THE PUBLIC ARE NOT PERMITTED IN THIS AREA



TT/MGP 21(1)



ARROW INDICATES COURSE DIRECTION

WHILE THE ROAD IS CLOSED THE PUBLIC ARE NOT PERMITTED IN THIS AREA



TT/MGP 21(2)

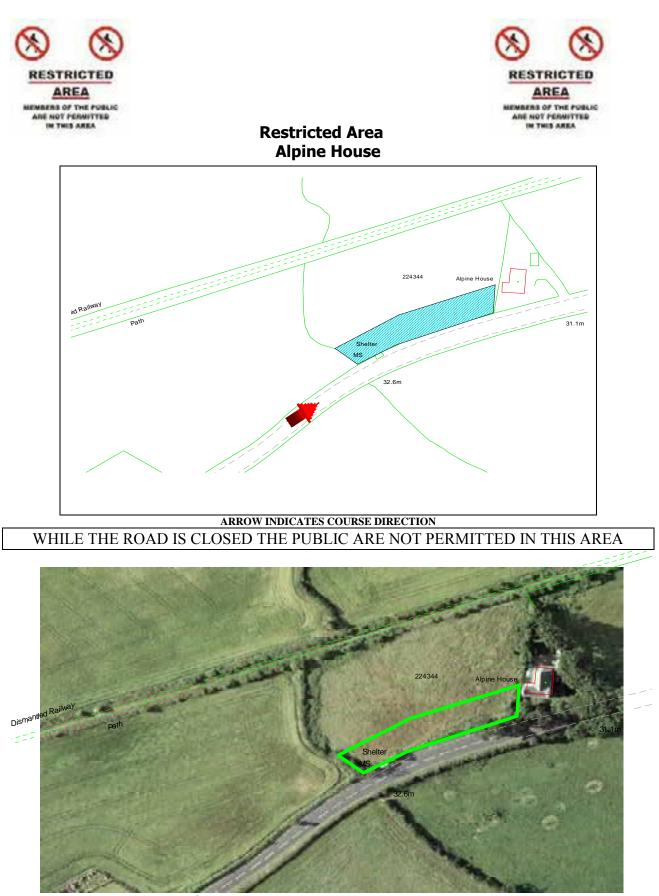


ARROW INDICATES COURSE DIRECTION

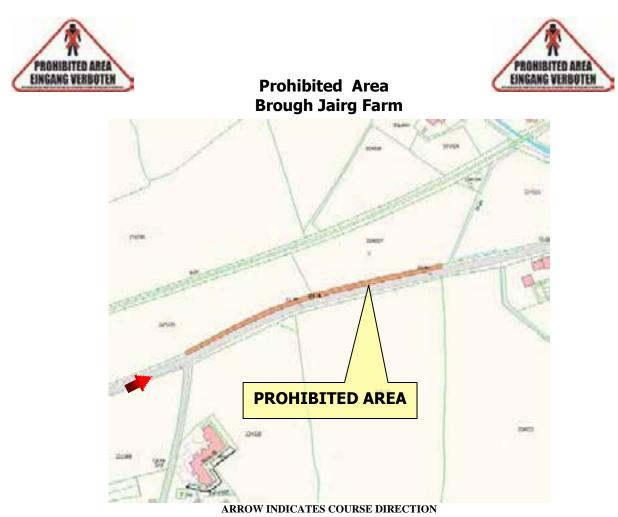
WHILE THE ROAD IS CLOSED THE PUBLIC ARE NOT PERMITTED IN THIS AREA



TT/MGP 21(3)



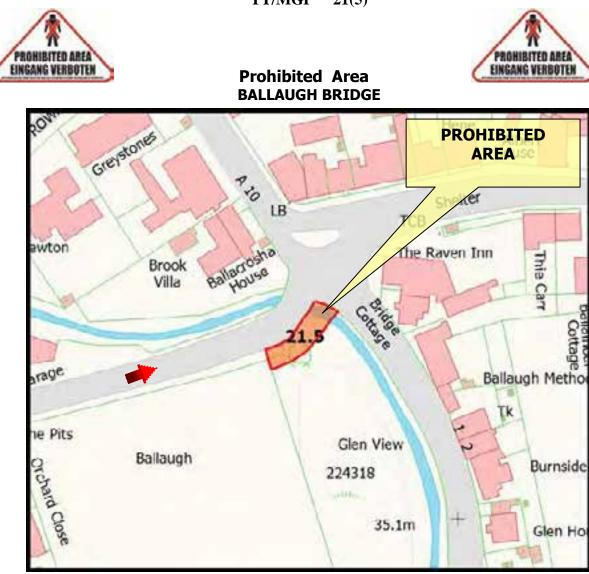
TT/MGP 21(4)



WHILE THE ROAD IS CLOSED THE PUBLIC ARE NOT PERMITTED IN THIS AREA



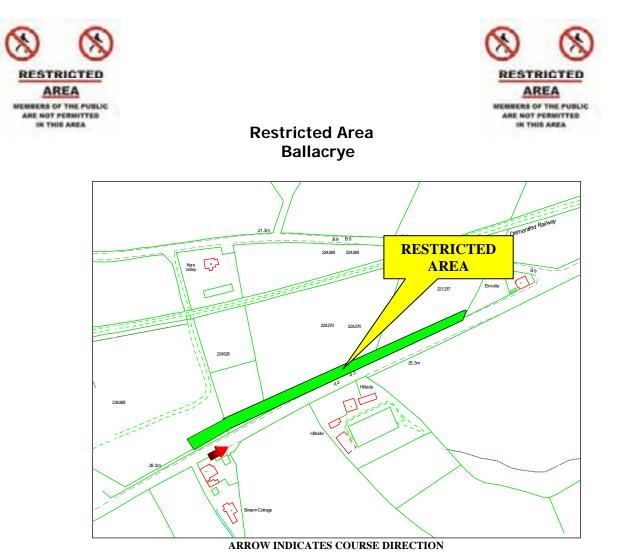
TT/MGP 21(5)



ARROW INDICATES COURSE DIRECTION

WHILE THE ROAD IS CLOSED THE PUBLIC ARE NOT PERMITTED IN THIS AREA

NO PHOTO AVAILABLE





IF YOU ARE IN OR REMAIN IN A PROHIBITED OR RESTRICTED AREA, YOU ARE BREAKING THE LAW AND COULD CAUSE THE RACE OR PRACTICE TO BE STOPPED UNAUTHORISED REMOVAL OF THIS SIGN MAY RESULT IN PROSECUTION

TT/MGP 22

TT/MGP 23(1)

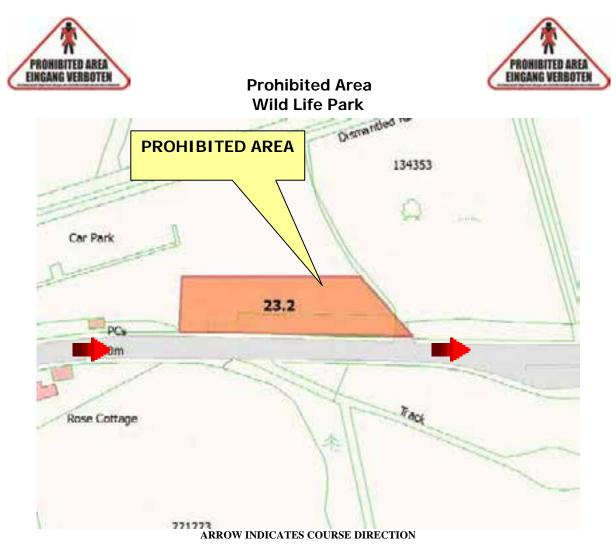


ARROW INDICATES COURSE DIRECTION

WHILE THE ROAD IS CLOSED THE PUBLIC ARE NOT PERMITTED IN THIS AREA



TT/MGP 23(2)



WHILE THE ROAD IS CLOSED THE PUBLIC ARE NOT PERMITTED IN THIS AREA







Prohibited Area Wild Life Park – Gob y Volley



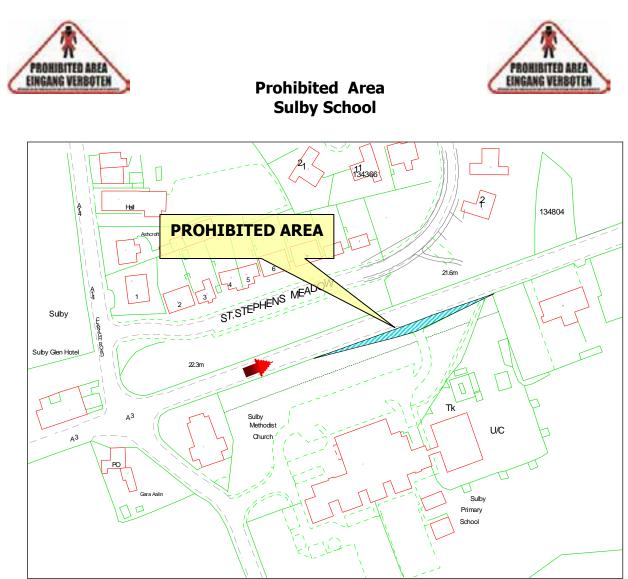
ARROW INDICATES COURSE DIRECTION

WHILE THE ROAD IS CLOSED THE PUBLIC ARE NOT PERMITTED IN THIS AREA





PHOTO NOT AVAILABLE



TT/MGP 24

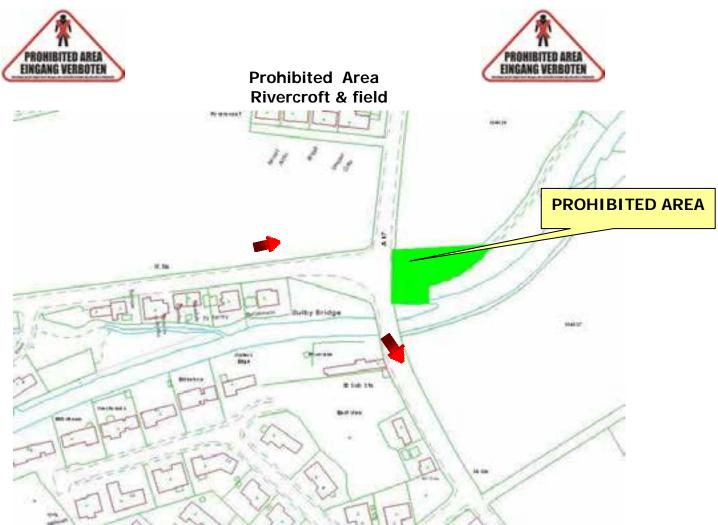
ARROW INDICATES COURSE DIRECTION

WHILE THE ROAD IS CLOSED THE PUBLIC ARE NOT PERMITTED IN THIS AREA

PHOTO NOT AVAILABLE

IF YOU ARE IN OR REMAIN IN A PROHIBITED OR RESTRICTED AREA, YOU ARE BREAKING THE LAW AND COULD CAUSE THE RACE OR PRACTICE TO BE STOPPED

UNAUTHORISED REMOVAL OF THIS SIGN MAY RESULT IN PROSECUTION



ARROW INDICATES COURSE DIRECTION

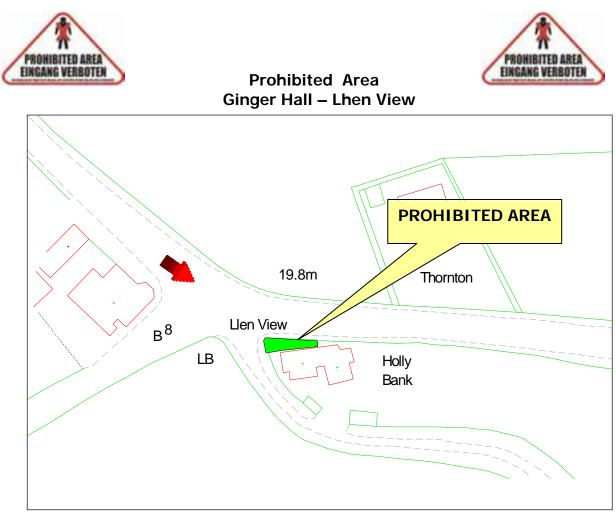
WHILE THE ROAD IS CLOSED THE PUBLIC ARE NOT PERMITTED IN THIS AREA



IF YOU ARE IN OR REMAIN IN A PROHIBITED OR RESTRICTED AREA, YOU ARE BREAKING THE LAW AND COULD CAUSE THE RACE OR PRACTICE TO BE STOPPED

UNAUTHORISED REMOVAL OF THIS SIGN MAY RESULT IN PROSECUTION

TT/MGP 26(1)



ARROW INDICATES COURSE DIRECTION

WHILE THE ROAD IS CLOSED THE PUBLIC ARE NOT PERMITTED IN THIS AREA



TT/MGP 26(2)

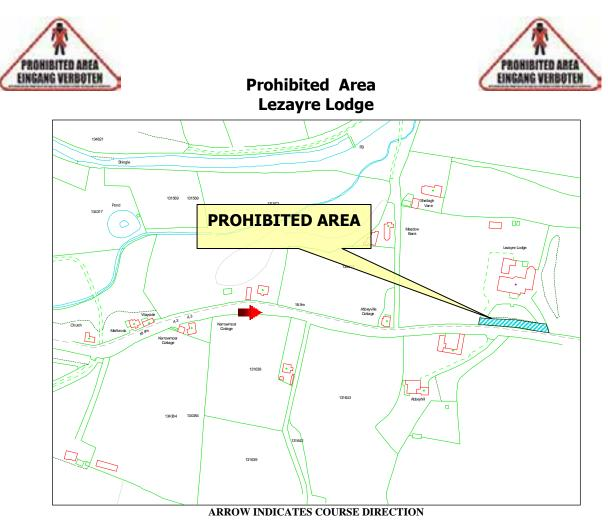


ARROW INDICATES COURSE DIRECTION

WHILE THE ROAD IS CLOSED THE PUBLIC ARE NOT PERMITTED IN THIS AREA











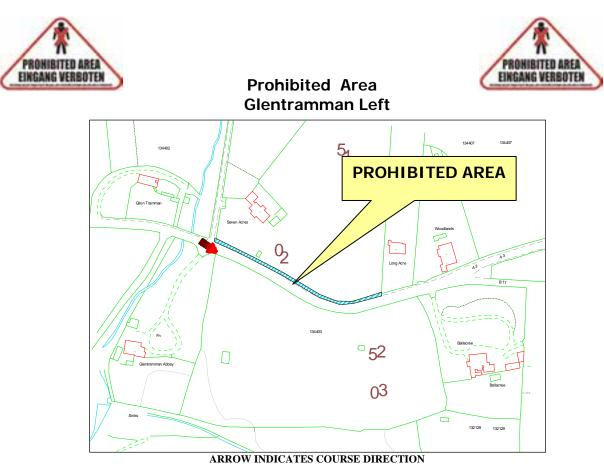
ARROW INDICATES COURSE DIRECTION



IF YOU ARE IN OR REMAIN IN A PROHIBITED OR RESTRICTED AREA, YOU ARE BREAKING THE LAW AND COULD CAUSE THE RACE OR PRACTICE TO BE STOPPED UNAUTHORISED REMOVAL OF THIS SIGN MAY RESULT IN PROSECUTION

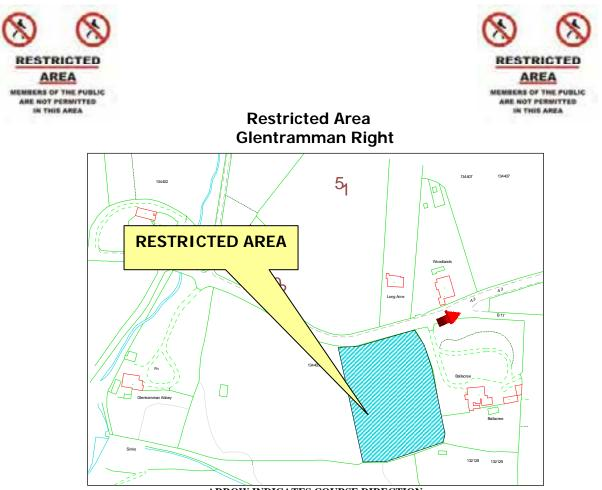
TT/MGP 27(3)







TT/MGP 28(2)



ARROW INDICATES COURSE DIRECTION

WHILE THE ROAD IS CLOSED THE PUBLIC ARE NOT PERMITTED IN THIS AREA





ARROW INDICATES COURSE DIRECTION

WHILE THE ROAD IS CLOSED THE PUBLIC ARE NOT PERMITTED IN THIS AREA



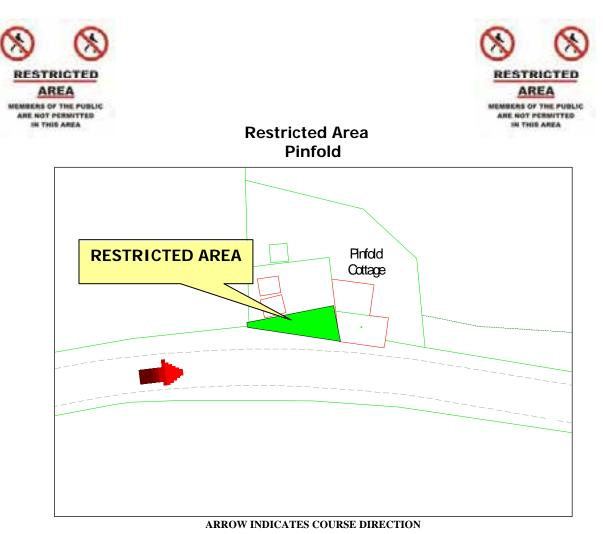
IF YOU ARE IN OR REMAIN IN A PROHIBITED OR RESTRICTED AREA, YOU ARE BREAKING THE LAW AND COULD CAUSE THE RACE OR PRACTICE TO BE STOPPED UNAUTHORISED REMOVAL OF THIS SIGN MAY RESULT IN PROSECUTION

TT/MGP 29



ARROW INDICATES COURSE DIRECTION



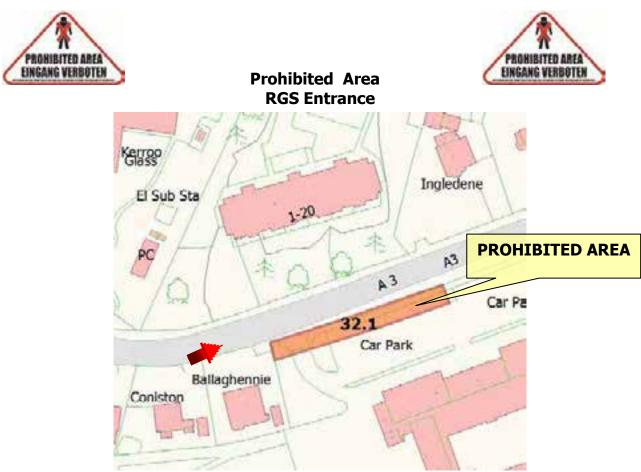




IF YOU ARE IN OR REMAIN IN A PROHIBITED OR RESTRICTED AREA, YOU ARE BREAKING THE LAW AND COULD CAUSE THE RACE OR PRACTICE TO BE STOPPED UNAUTHORISED REMOVAL OF THIS SIGN MAY RESULT IN PROSECUTION

TT/MGP 31

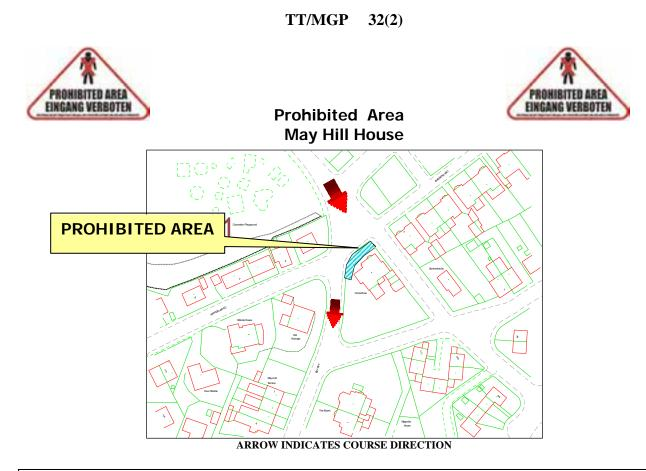
TT/MGP 32(1)



ARROW INDICATES COURSE DIRECTION

WHILE THE ROAD IS CLOSED THE PUBLIC ARE NOT PERMITTED IN THIS AREA



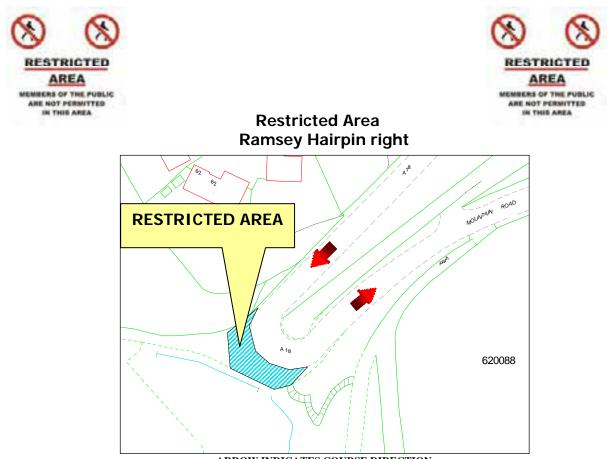




IF YOU ARE IN OR REMAIN IN A PROHIBITED OR RESTRICTED AREA, YOU ARE BREAKING THE LAW AND COULD CAUSE THE RACE OR PRACTICE TO BE STOPPED

UNAUTHORISED REMOVAL OF THIS SIGN MAY RESULT IN PROSECUTION

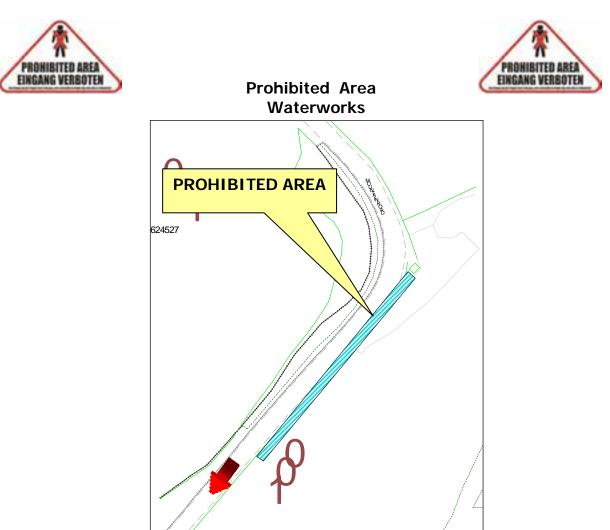
TT/MGP 33(2)



ARROW INDICATES COURSE DIRECTION

WHILE THE ROAD IS CLOSED THE PUBLIC ARE NOT PERMITTED IN THIS AREA





ARROW INDICATES COURSE DIRECTION





ARROW INDICATES COURSE DIRECTION



IF YOU ARE IN OR REMAIN IN A PROHIBITED OR RESTRICTED AREA, YOU ARE BREAKING THE LAW AND COULD CAUSE THE RACE OR PRACTICE TO BE STOPPED UNAUTHORISED REMOVAL OF THIS SIGN MAY RESULT IN PROSECUTION

TT/MGP 35

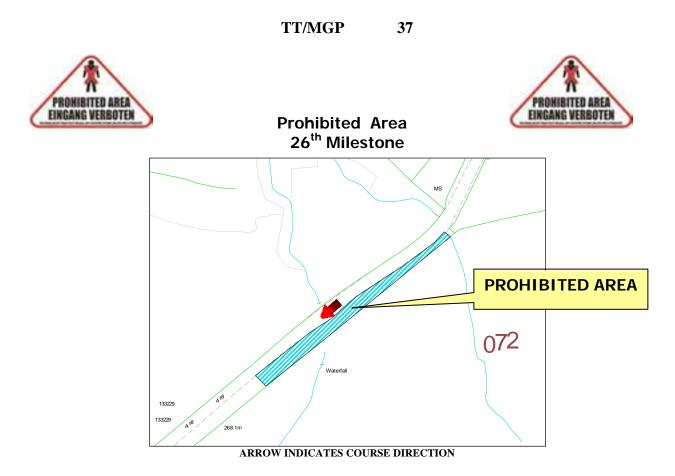
<image><image><image><image><image>

TT/MGP 36(2)

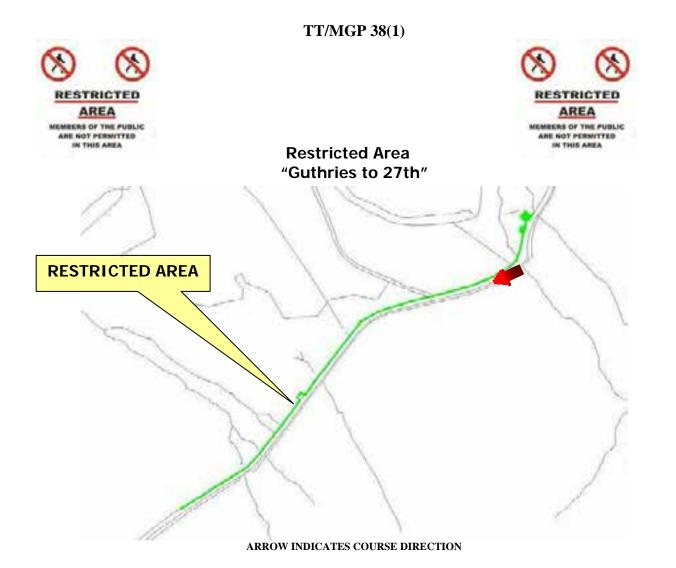
ARROW INDICATES COURSE DIRECTION

WHILE THE ROAD IS CLOSED THE PUBLIC ARE NOT PERMITTED IN THIS AREA









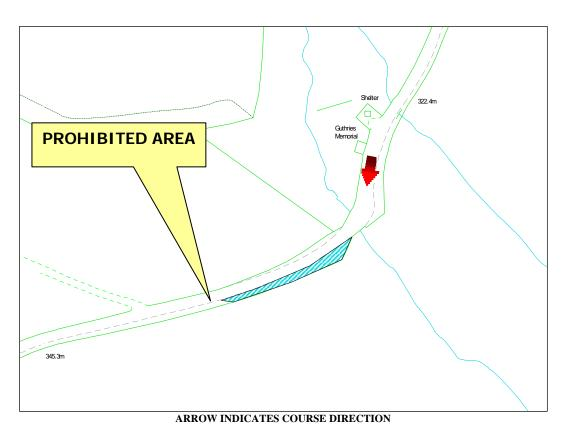


TT/MGP 38(2)



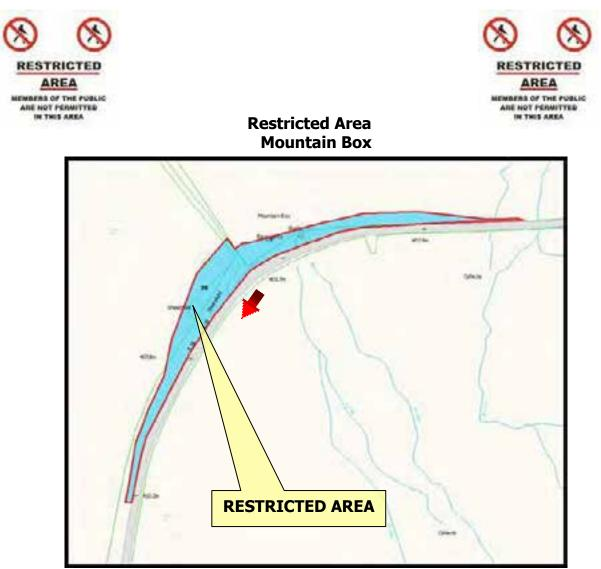


Prohibited Area Guthries left



WHILE THE ROAD IS CLOSED THE PUBLIC ARE NOT PERMITTED IN THIS AREA





TT/MGP 39

ARROW INDICATES COURSE DIRECTION

WHILE THE ROAD IS CLOSED THE PUBLIC ARE NOT PERMITTED IN THIS AREA





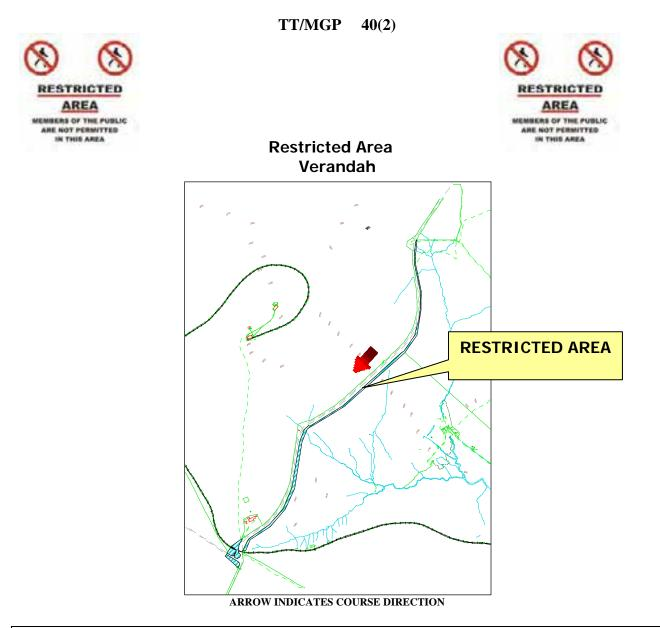
ARROW INDICATES COURSE DIRECTION

WHILE THE ROAD IS CLOSED THE PUBLIC ARE NOT PERMITTED IN THIS AREA



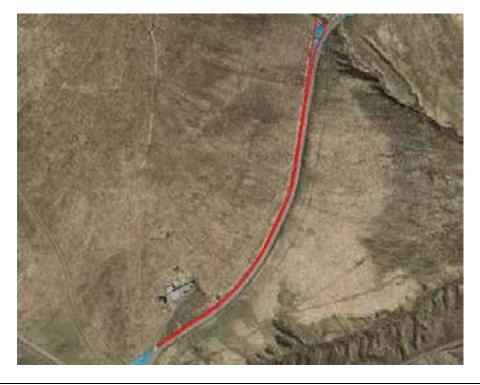
IF YOU ARE IN OR REMAIN IN A PROHIBITED OR RESTRICTED AREA, YOU ARE BREAKING THE LAW AND COULD CAUSE THE RACE OR PRACTICE TO BE STOPPED UNAUTHORISED REMOVAL OF THIS SIGN MAY RESULT IN PROSECUTION

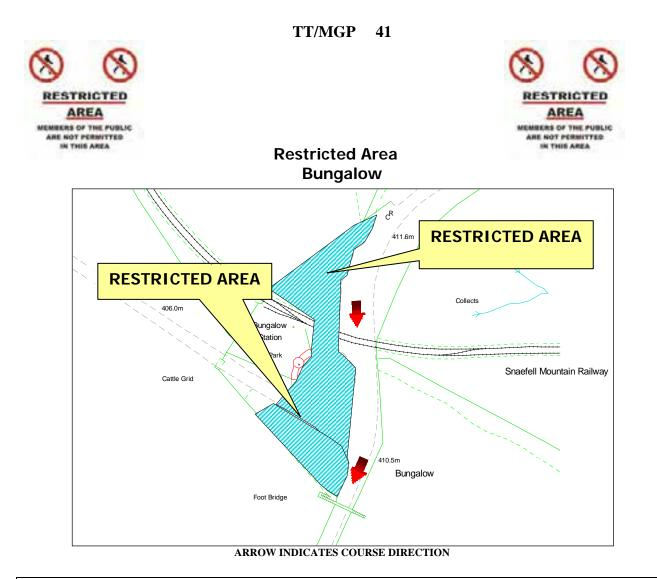
TT/MGP 40(1)













TT/MGP 42(1)



ARROW INDICATES COURSE DIRECTION

WHILE THE ROAD IS CLOSED THE PUBLIC ARE NOT PERMITTED IN THIS AREA



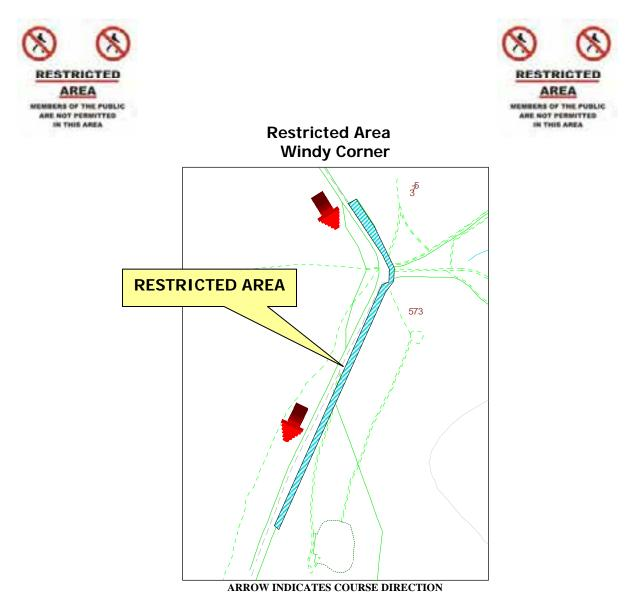




IF YOU ARE IN OR REMAIN IN A PROHIBITED OR RESTRICTED AREA, YOU ARE BREAKING THE LAW AND COULD CAUSE THE RACE OR PRACTICE TO BE STOPPED UNAUTHORISED REMOVAL OF THIS SIGN MAY RESULT IN PROSECUTION

TT/MGP 42(2)

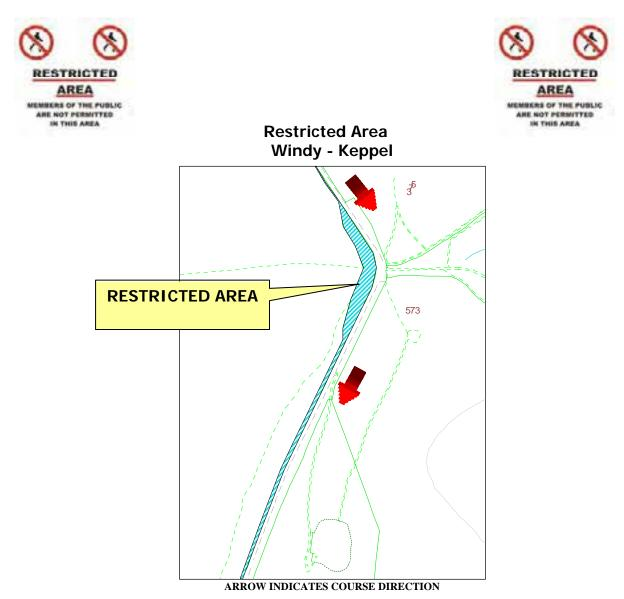
TT/MGP 43(1)



WHILE THE ROAD IS CLOSED THE PUBLIC ARE NOT PERMITTED IN THIS AREA



TT/MGP 43(2)



WHILE THE ROAD IS CLOSED THE PUBLIC ARE NOT PERMITTED IN THIS AREA



TT/MGP 43(2)



ARROW INDICATES COURSE DIRECTION

WHILE THE ROAD IS CLOSED THE PUBLIC ARE NOT PERMITTED IN THIS AREA





Prohibited Area






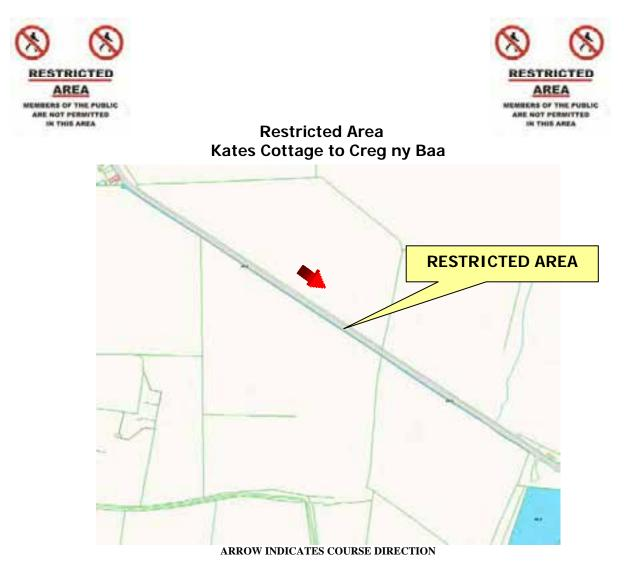


ARROW INDICATES COURSE DIRECTION

WHILE THE ROAD IS CLOSED THE PUBLIC ARE NOT PERMITTED IN THIS AREA



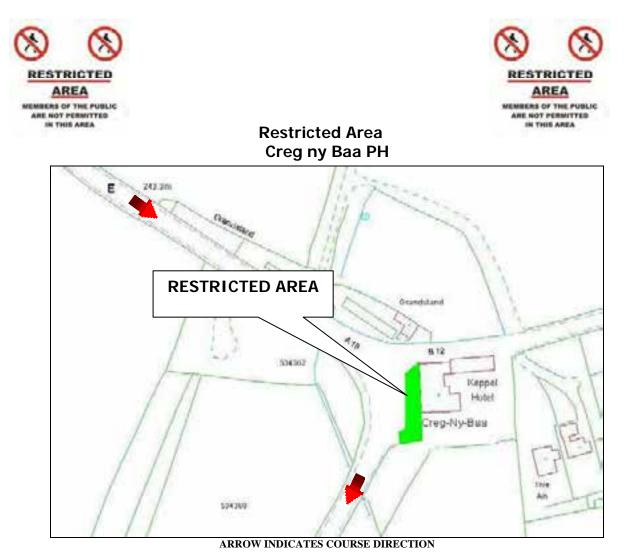
TT/MGP 45(1)(2)



WHILE THE ROAD IS CLOSED THE PUBLIC ARE NOT PERMITTED IN THIS AREA



TT/MGP 46(1)



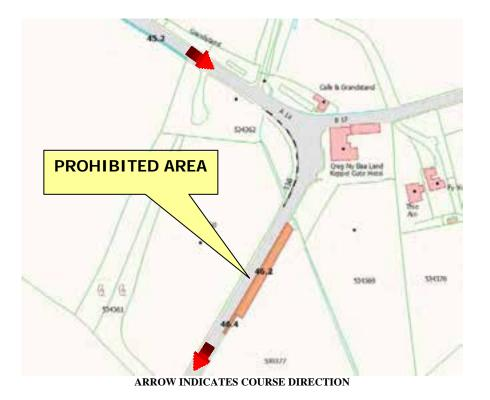
WHILE THE ROAD IS CLOSED THE PUBLIC ARE NOT PERMITTED IN THIS AREA





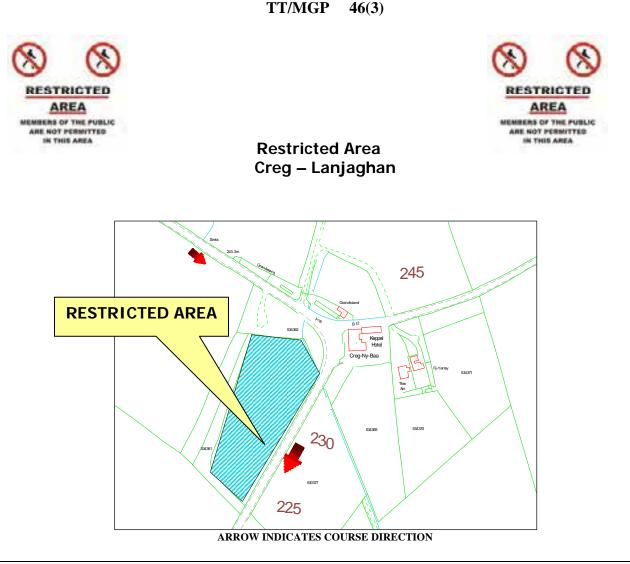


Prohibited Area Creg ny Baa



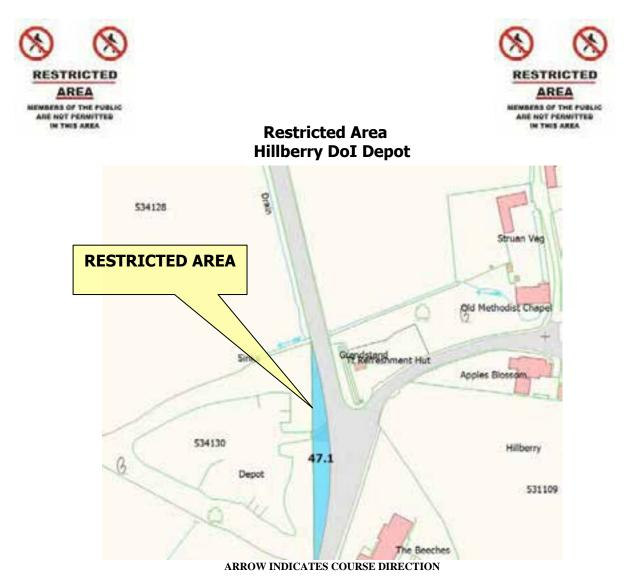
WHILE THE ROAD IS CLOSED THE PUBLIC ARE NOT PERMITTED IN THIS AREA







TT/MGP 47(1)



WHILE THE ROAD IS CLOSED THE PUBLIC ARE NOT PERMITTED IN THIS AREA



TT/MGP 47(3)



ARROW INDICATES COURSE DIRECTION

WHILE THE ROAD IS CLOSED THE PUBLIC ARE NOT PERMITTED IN THIS AREA



TT/MGP 47(2)

RESTRICTED


AREA

S OF THE PUBLIC

NOT PERMITTED



WHILE THE ROAD IS CLOSED THE PUBLIC ARE NOT PERMITTED IN THIS AREA





TT/MGP

48

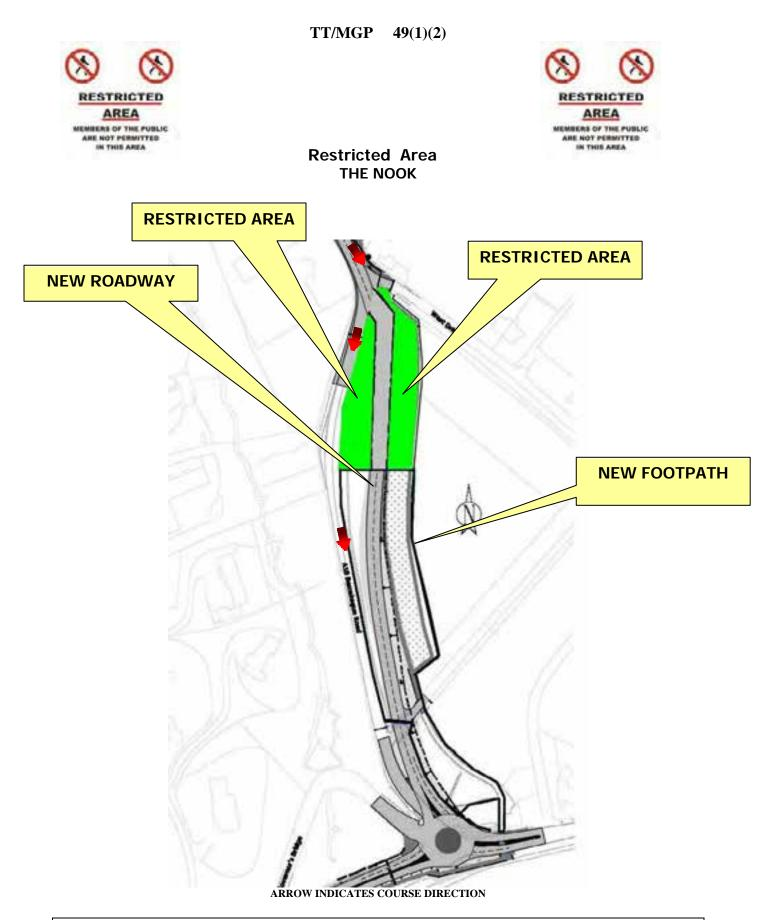
ARROW INDICATES COURSE DIRECTION

WHILE THE ROAD IS CLOSED THE PUBLIC ARE NOT PERMITTED IN THIS AREA

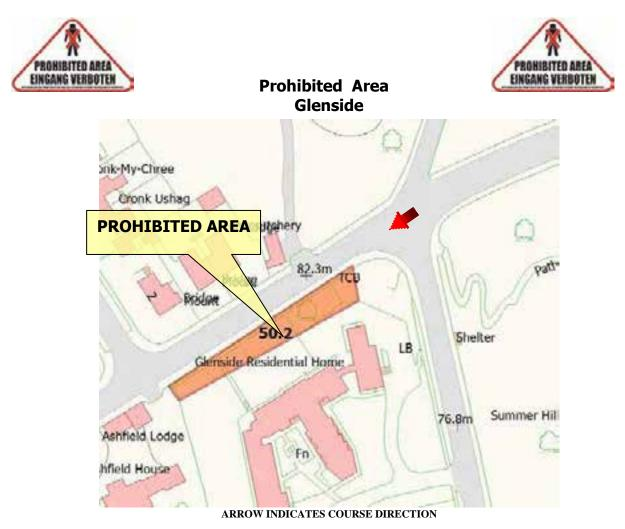








TT/MGP 50(2)



WHILE THE ROAD IS CLOSED THE PUBLIC ARE NOT PERMITTED IN THIS AREA

